Seagrass restoration in North Wales: first results

Stijn den Haan | Project Seagrass

Reece Halstead | North Wales Wildlife Trust

28 February 2024



Why?

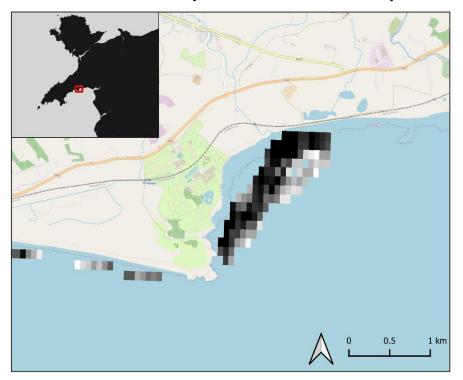
Seagrass Ocean Rescue North Wales

Ecology: plant seagrass (*Zostera marina*) over an area of 10 hectares across North Wales by 2026.

Community: secure the future of healthy seagrass meadows across North Wales.

First step: identify potential restoration sites

Habitat suitability model for Pen Llŷn







Identified sites on Pen Llŷn and Ynys Môn



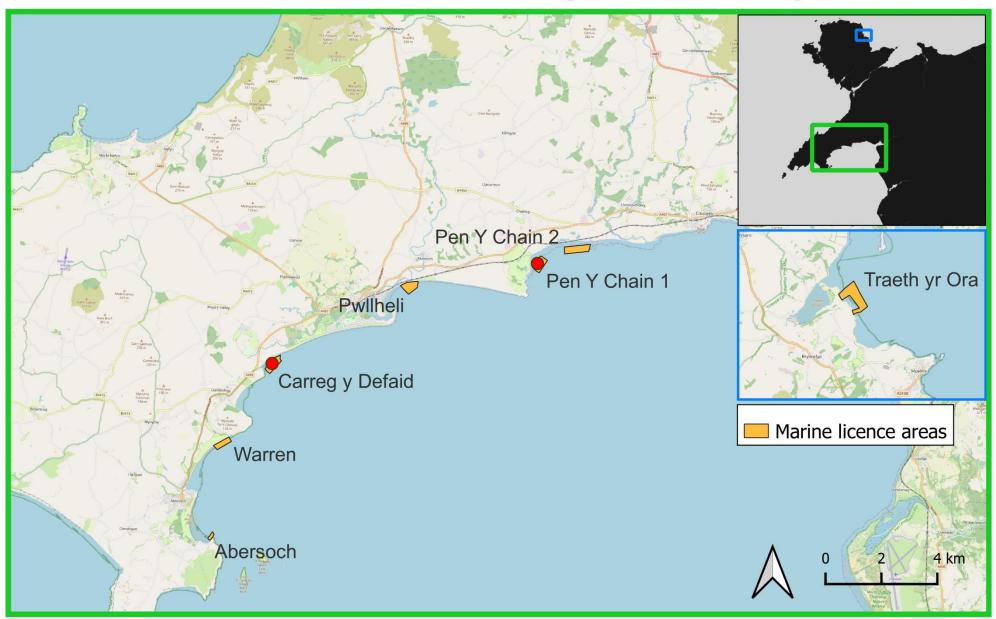
Seed collection, processing, and cleaning







Identified sites on Pen Llŷn and Ynys Môn



February 2023: intertidal planting trial









2023: planted 200,000 seeds spread over c. 3000 m²







Number of seagrass shoots per planting method



Planting methods

2024 planting activities

340,000 seeds planted in February



700,000 seeds about to be planted





Linking Seagrass Ocean Rescue to the Local Community







Local community at the heart of the project

Feeding directly into the science to restore seagrass in North Wales

Engaging locals to become seagrass guardians and build a project legacy









Working with diverse community groups

Individual and community group volunteering
Engaging in a range of ways
Meeting people where they are









Offering a range of activities...

Summer seagrass seed collecting
By diving, snorkeling or wading
Community group camping









Hands-on Practical work

Hemp bag filling and planting
DIS (Direct Injection Seeding) seagrass planting
Seagrass fragment transplanting


form, Mr. Roberts fortunately having a likeness of him in his possession, and which, we are told, is the only one ever taken of the bard.

The proposed substitute for cotton, Zostera Marina, is no stranger to the Menai. We are informed by a correspondent at Beaumaris, whose pen has supplied us with more than one able article on Seashore Natural History, that this singular plant grows in considerable quantities on Sir R. Bulkeley's property at Puffin Island. It is remarkable, that that portion of the straits, in which, at lowest tides, it is found, bears the name of Gwaun yr Ynys—"The Meadow of the Island"—as though from the grass-like appearance of this plant; yet this name may be a relic of the time long past, when all the land from Priestholme to Penmaenmawr was inhabited and pastured.

DRAWING.—The following students have received

wendin o'clock rocks, and fiel vered, it is su was ne Acco the ere ing pos proceed the pla hausen. Lieut. hausen Mrs. W Comma The

every







Archiving & Anecdotal Memory Collecting

Monthly archive, museum and gallery visits
Training and self-led record searching
Upcoming focus on anecdotal records









Ocean Rescue Champion Scheme

11–16-year-olds, progressing to mentors12-month programme of marine activitiesPractical, advocacy and outreach work













